



India Meteorological Department

PRESS RELEASE-1

Time of issue: 1500 hours IST Dated: 23rd May, 2024

Sub: Well-Marked Low pressure Area over Westcentral and adjoining South Bay of Bengal (Pre-Cyclone Watch for West Bengal Coast)

An upper air cyclonic circulation in lower tropospheric levels developed over southwest Bay of Bengal in the early morning (0530 hours IST) of 21st May, 2024. Under its influence a low pressure area formed over southwest and adjoining westcentral Bay of Bengal in the early morning (0530 hours IST) of 22nd May, 2024. It moved northeastwards and lay as a well-marked low pressure area over westcentral & adjoining south Bay of Bengal in the morning (0830 hours IST) of today, the 23rd May, 2024.

It is very likely to continue to move northeastwards and concentrate into a Depression over central parts of Bay of Bengal by morning of 24th May, 2024. Thereafter, it is very likely to continue to move northeastwards, intensify further into a cyclonic storm over eastcentral Bay of Bengal by 25th May morning. Subsequently, it would move nearly northwards and reach near Bangladesh and adjoining West Bengal coasts by 26th May evening as a severe cyclonic storm.

Warnings (Graphics Attached):

Heavy Rainfall Warning:

- (a) Light to moderate rainfall at most places with heavy to very heavy rainfall at isolated places is likely over coastal districts of West Bengal and adjoining districts of North Odisha on 26th and 27th May.
- (b) Light to moderate rainfall at most places with heavy to very heavy rainfall at isolated places is likely over Mizoram, Tripura and South Manipur on 26th and 27th May.

Wind Warning:

- ❖ Squally weather with wind speed reaching 40-50 kmph gusting to 60 kmph is likely to prevail over central and adjoining South Bay of Bengal on 23rd May. It would become 50-60 kmph gusting to 70 kmph over central Bay of Bengal on 24th May.
- It would extend to adjoining areas of North Bay of Bengal with gale wind speed reaching 60-70 kmph gusting to 80 kmph from 25th May morning. It would

Contact: Cyclone Warning Division, Office of the Director General of Meteorology,

India Meteorological Department, Ministry of Earth Sciences.

Phone:(91) 11-24652484, FAX: (91) 11-24643128, 24623220, E-mail:cwdhq2008@gmail.com, Website:

rsmcnewdelhi.imd.gov.in

Spatial rainfall distribution: Isolated: <25%, A few: 26-50%, Many: 51-75%, Most: 76-100%

- further increase becoming 100-110 kmph gusting to 120 kmph over north Bay of Bengal and 70-80 kmph gusting to 90 kmph over adjoining central Bay of Bengal from 26th morning for subsequent 24 hours.
- Squally wind speed reaching 40-50 kmph gusting to 60 kmph is likely along & off Bangladesh, West Bengal and adjoining North Odisha coasts from 25th May evening.
- ❖ Squally wind speed reaching 40-50 kmph gusting to 60 kmph is likely over Andaman Islands and North Andaman Sea on 23rd and 24th May.

Sea condition:

Sea condition is likely to be:

- ❖ Rough to very rough over central and adjoining south Bay of Bengal from 23rd May and over North Bay of Bengal from 24th May evening. It would become high over central Bay of Bengal from 25th May morning and High to Very High over North Bay of Bengal from 25th evening till 27th May morning.
- Rough to very rough along & off Bangladesh, West Bengal and adjoining North Odisha coasts from 25th May evening and high along & off Bangladesh and West Bengal coasts from 26th noon onwards till 27th May morning.
- ❖ Rough to very rough over Andaman Islands and North Andaman Sea on 23rd and 24th May.

Fishermen Warning:

Fishermen are advised not to venture into south Bay of Bengal till 24th May, central Bay of Bengal till 26th May and North Bay of Bengal from 24th May onwards till morning of 27th May. Fishermen out at sea are advised to return to the coast.

The system is under continuous surveillance and the next Press Release will be issued at 1430 hours IST of 24th May, 2024.

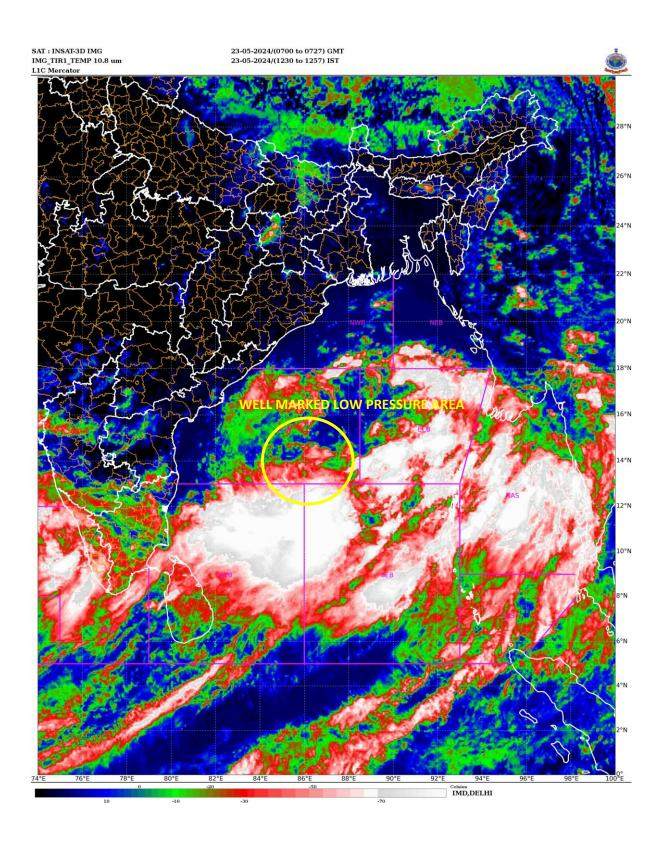
For regular updates kindly visit www.rsmcnewdelhi.imd.gov.in and www.mausam.imd.gov.in

Contact: Cyclone Warning Division, Office of the Director General of Meteorology, India Meteorological Department, Ministry of Earth Sciences.

Phone:(91) 11-24652484, FAX: (91) 11-24643128, 24623220, E-mail:cwdhq2008@gmail.com, Website:

rsmcnewdelhi.imd.gov.in

Spatial rainfall distribution: Isolated: <25%, A few: 26-50%, Many: 51-75%, Most: 76-100%



Contact: Cyclone Warning Division, Office of the Director General of Meteorology, India Meteorological Department, Ministry of Earth Sciences.

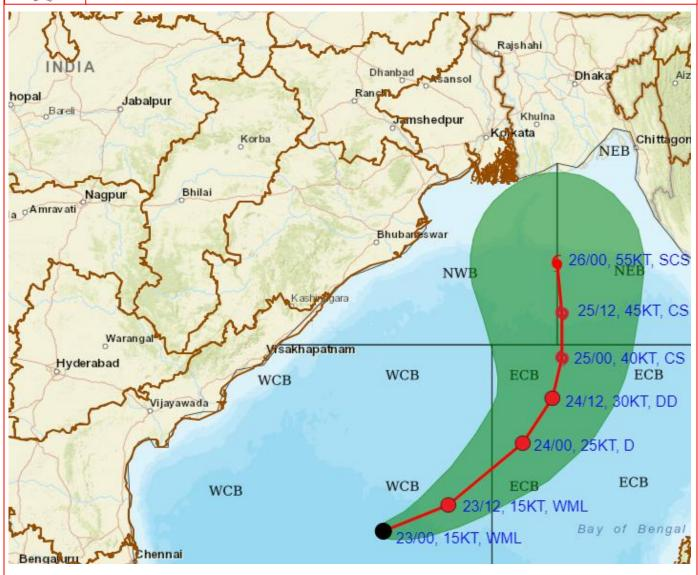
Phone:(91) 11-24652484, FAX: (91) 11-24643128, 24623220, E-mail:cwdhq2008@gmail.com, Website:

rsmcnewdelhi.imd.gov.in

Spatial rainfall distribution: Isolated: <25%, A few: 26-50%, Many: 51-75%, Most: 76-100%



PRE-GENESIS FORECAST TRACK ALONGWITH CONE OF UNCERTAINITY IN ASSOCIATION WITH LOW PRESSURE AREA OVER WESTCENTRAL & ADJOINING SOUTHWEST BAY OF BENGAL BASED ON 0300 UTC (0830 IST) OF 23RD MAY 2024.



DATE/TIME IN UTC IST=UTC + 0530

L: LOW PRESSURE AREA

WML: WELL MARKED LOW PRESSURE AREA

D: DEPRESSION (17-27 KT)


DD: DEEP DEPRESSION (28-33 KT) CS: CYCLONIC STORM (34-47 KT)

SCS: SEVERE CYCLONIC STORM (48-63KT)

VSCS: VERY SEVERE CYCLONIC STORM (64-89 KT)

ESCS: EXTREMELY SEVERE CYCLONIC STORM (90-119 KT)

SuCS: SUPER CYCLONIC STORM € 120 KT)



Contact: Cyclone Warning Division, Office of the Director General of Meteorology,

India Meteorological Department, Ministry of Earth Sciences.

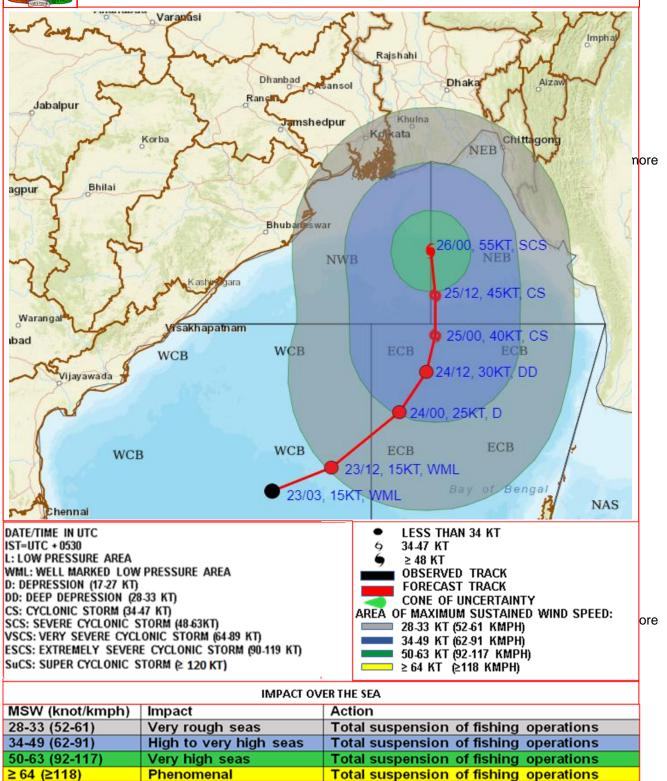
Phone:(91) 11-24652484, FAX: (91) 11-24643128, 24623220, E-mail:cwdhq2008@gmail.com, Website:

rsmcnewdelhi.imd.gov.in

Spatial rainfall distribution: Isolated: <25%, A few: 26-50%, Many: 51-75%, Most: 76-100%



PRE-GENESIS FORECAST TRACK ALONGWITH QUADRANT WIND DISTRIBUTION IN ASSOCIATION WITH LOW PRESSURE AREA OVER WESTCENTRAL & ADJOINING SOUTHWEST BAY OF BENGAL BASED ON 0300 UTC (0830 IST) OF 23RD MAY 2024.



Contact: Cyclone Warning Division, Office of the Director General of Meteorology,

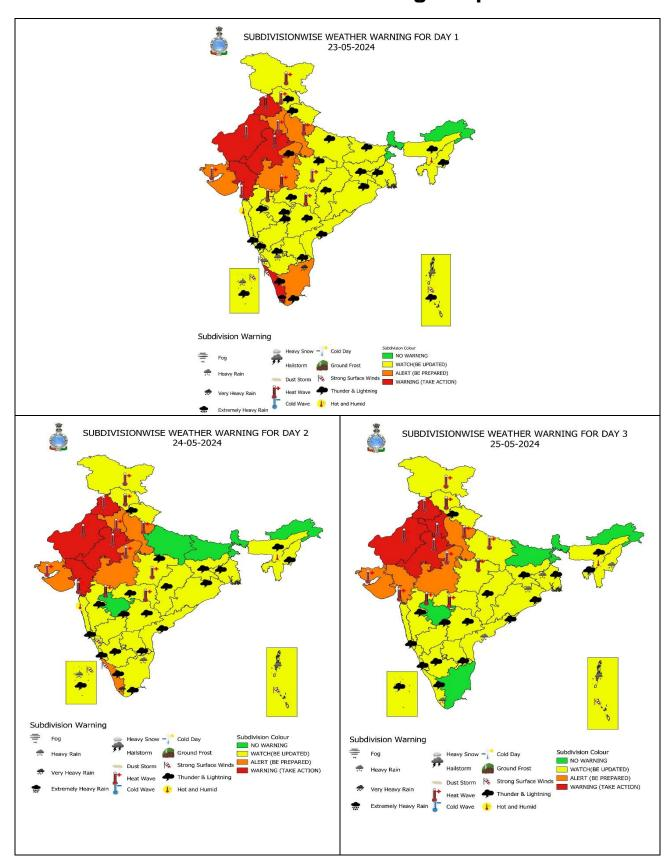
India Meteorological Department, Ministry of Earth Sciences.

Phone:(91) 11-24652484, FAX: (91) 11-24643128, 24623220, E-mail:cwdhq2008@gmail.com, Website:

rsmcnewdelhi.imd.gov.in

Spatial rainfall distribution: Isolated: <25%, A few: 26-50%, Many: 51-75%, Most: 76-100%

Multi-Hazard Warning Graphics

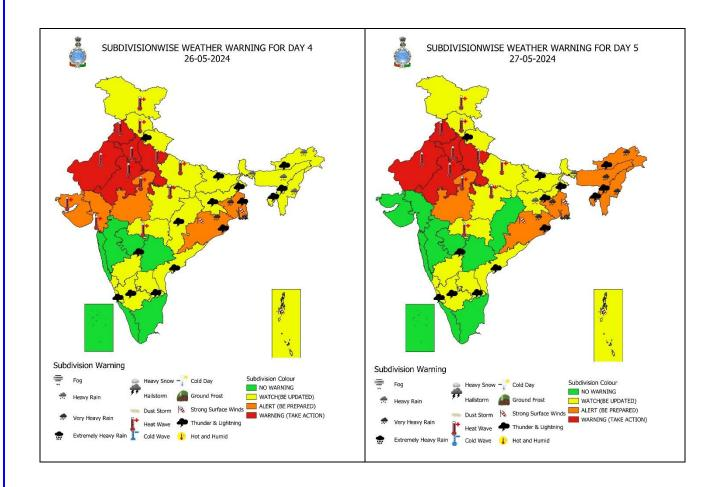


Contact: Cyclone Warning Division, Office of the Director General of Meteorology, India Meteorological Department, Ministry of Earth Sciences.

Phone:(91) 11-24652484, FAX: (91) 11-24643128, 24623220, E-mail:cwdhq2008@gmail.com, Website:

rsmcnewdelhi.imd.gov.in

Spatial rainfall distribution: Isolated: <25%, A few: 26-50%, Many: 51-75%, Most: 76-100%



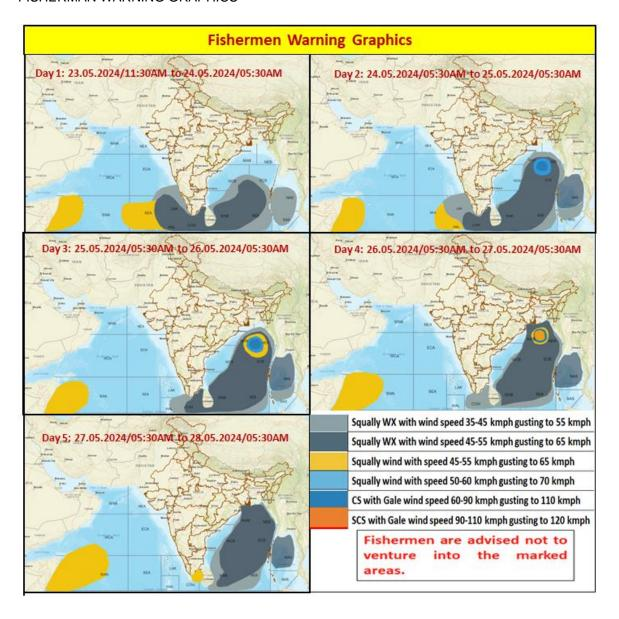
Contact: Cyclone Warning Division, Office of the Director General of Meteorology, India Meteorological Department, Ministry of Earth Sciences.

Phone:(91) 11-24652484, FAX: (91) 11-24643128, 24623220, E-mail:cwdhq2008@gmail.com, Website:

rsmcnewdelhi.imd.gov.in

Spatial rainfall distribution: Isolated: <25%, A few: 26-50%, Many: 51-75%, Most: 76-100%

FISHERMAN WARNING GRAPHICS



Contact: Cyclone Warning Division, Office of the Director General of Meteorology, India Meteorological Department, Ministry of Earth Sciences.

Phone:(91) 11-24652484, FAX: (91) 11-24643128, 24623220, E-mail:cwdhq2008@gmail.com, Website:

rsmcnewdelhi.imd.gov.in

Spatial rainfall distribution: Isolated: <25%, A few: 26-50%, Many: 51-75%, Most: 76-100%